### **TUI MINE and Te AROHA TRIG**

**260 Series Map**: Paeroa T13 **Topo50 Map**: BC35 Paeroa

**How to get to START:** Starting point is Te Aroha which is about 2 hours drive north-east of Taupo. The access route is virtually all on main roads using SH1 up through Putararu then due north on SH27 from Tirau. Pass through Matamata and Wahora on SH27 then turn off right after crossing the twin railway tracks on to Wardville Road and then picking up the well signposted road for Te Aroha. In Te Aroha follow the signs off SH26 for the Domain and park near the hot pools (**WP01** 31masl)

**Rough description:** A hard circular tramp of around 6 hours covering 13.5km with over 900 metres of ascent and descent from the Domain in Te Aroha, up past the Tui Mine then over Te Aroha Summit with its giant communications mast and back down to the Domain.

**Detail:** From the road in the Domain find the track going up the side of the Hot Pools, there are quite clear signs as you "hit the hill" on this wide manicured tourist track with signs for the Tui Mine and Tui Mine Track.

After 10 minutes quite steeply uphill go straight at a track junction (**WP02** 75masl) and 5 minutes later meet a motorable (**WP3** 79masl) track; continue uphill on the sign-posted track soon to pass the town's water storage tanks and a road to get back on the walking track. This area is riddled with walking tracks, bike tracks and motorable tracks so keep an eye open for all track signs – these can be difficult to spot as they are all rather small and not the normal large, easy-to-spot DoC signs.

After a couple more track junctions the path does become more of a back-country track suited to trampers' needs and some care is needed as there are a lot of steps and they are constructed using rounded logs with chicken-wire but these logs are lethally slippery when wet. After 45 minutes go right at a Y-fork (WP6 127masl) and soon pass under a suspended water pipe – if you do not see this pipe overhead then check back at the last junction and try again. Fifteen minutes later cross the stream line directly below a concrete wall (WP7 161masl) which has the stream dammed behind it. This is a good point for a refreshment break as from here on the slopes increase quite dramatically and there are quite a few hefty "grunts" as you get up the hill.

In about 90 minutes meet a contour track at a T-junction (WP08 291masl) – this is signed Tui Track to the left and a Look-out to the right, go left on the contour and soon after passing over a bridge go right uphill on a smaller way-marked track (WP09 267masl).

After a lot more uphill work there is an indistinct minor crest (**WP10**<sub>384masl</sub>) then the track descends to a junction where, going right, there is a small waterfall whilst the route goes left.

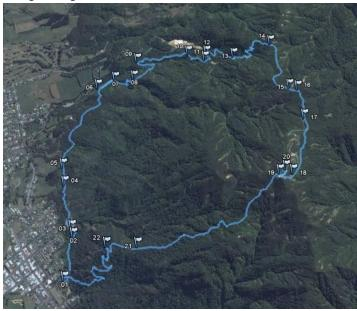
NZ Grid GPS: Geodetic Datum 1949 NZTM GPS: NZTM and WGS 84


Location



The tramp can be seen above as the RED line.

### Google Image



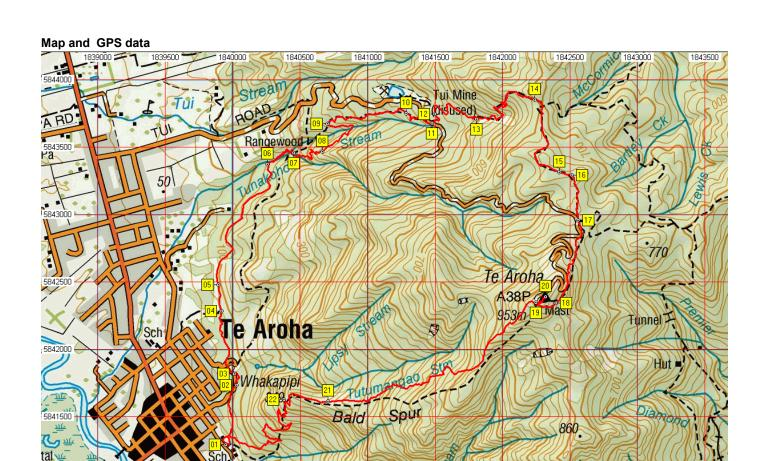


# Road crossing at WP11



Soon the track crosses a wide gravel road (**WP11**421masl) then continues till it comes into the open at a major junction where several gravel roads meet (**WP12**435masl) and the track continues northwards upslope. Around 2:30 minutes a spur road is noticed down to the right where the damage done to a stream line by mining activities can be studied (**WP13** 507masl) before grinding up the next part of the track which is very rough. Once the track passes through a landscape devastated by the mining and covered with various artifacts, such as lumps of old iron and sections of rail, the track improves and a small minor crest is reached (**WP14**708masl). Soon a rolling, more-open area with low bush plus trees is reached – if the weather is good then views from here are reportedly good.

A small branch off the wide open track (**WP16**777masl) makes a good target for lunch then soon after this there is a cheering notice (**WP17**768masl) advising that the summit of mount Te Aroha is only one hour away – all uphill! After about 4 hours or so some wooden steps (**WP18**897masl) lead up into the open close to the gravel road and the summit.



### Waypoints - NZ Grid **NZTM** Easting 2750225 Easting 1839939 Park at hot pools on Te Aroha Domain 03 04 05 06 07 08 09 10 11 12 13 14 15 16 17 18 20 21 75.0 78.9 10min; steeply uphill to T-junction and straight for Tui Mine Track 15min; meet motorable track, follow Tui Track up past water tanks and over road again 84.1 22min; major tracks junction, go upwards then left 25min; yet another track junction, go straight heading north 96.0 127 1840246 45min; Y-junction, go right in woodland passing under suspended water pipe 1 hour; cross stream line directly below concrete weir then start major grunt upslope 1:30min; meet Tui Track & Look-out sign after 15 mins grunt on fair track 291 1840652 2751564 384 1:40min; whilst on contour path after crossing bridge go off uphill, right on smaller track 2 hours; minor crest on track with orange triangualar markers then down to junction, go left. 2:08min; exit to gravel road, go straight-over back on to track 2:15min; track and info signs at road junction - continue northwards 2:25min; small spur road down to the right for view of old mine works and very eroded stream line 2:55min; after devastated mine area reach small crest in wet woodland. Down & right at Y fork 3:15min; into more open rolling area with low bush and trees. Views if good weather 2752699 6404862 780 2752838 768 3:30min; lunch spot in semi open where track sign indicates off right from wider track 3:45min; major cross roads with sign indicating straight ahead with summit of Te Aroha at 1 hour

There is now some rough walking almost on the contour with a fair number of rocky outcrops slowly gaining height till the track exits from the Dog Kennel Flat track (no flats were seen whilst coming up this track) on to the road (WP19 953masl) below the Te Aroha communications mast. A short stroll upslope from here gets to the Te Aroha trig from where even the South Island can be seen on a good day. After this it is back down the access road to pick up the track sign-posted "Te Aroha Domain 90 minutes".

4:10min; wooden stairs then into the open below the road very close to summit 4:45min; exit from Dog Kennel Flats track on to road below Te Aroha mast

4:55min; Te Aroha Trig and indicator table for views 5:35min; T-junction on very long continuous descent with right for Horseman's Track. Go straight

6:15min; viewing platform overlooking Te Aroha before serious, never-ending zig-zags to Domain

## Stream eroded by mining

2752525



From here it is relentlessly downhill with few notable features, apart from the tricky bits, until a track junction is arrived at (WP21 382masl) where the route goes straight ahead whilst the right is labelled the Horseman's Track. Thirty to forty minutes further on there is a viewing platform with good vistas over Te Aroha town then there is a series of never-ending zigzags back down to the Domain at the spot where the walk started at the Hot Pools.

The whole walk takes between five and a half to six and a half hours depending on walking speed and fitness.

# Area devastated by mining



Notes:	•	GPS Garmin GPSMan60 CSx on WGS84 and NZTM

- WP = Waypoint as taken by GPS unit
- masl = metres above sea level

April 2009

1840695

**NZ** Grid